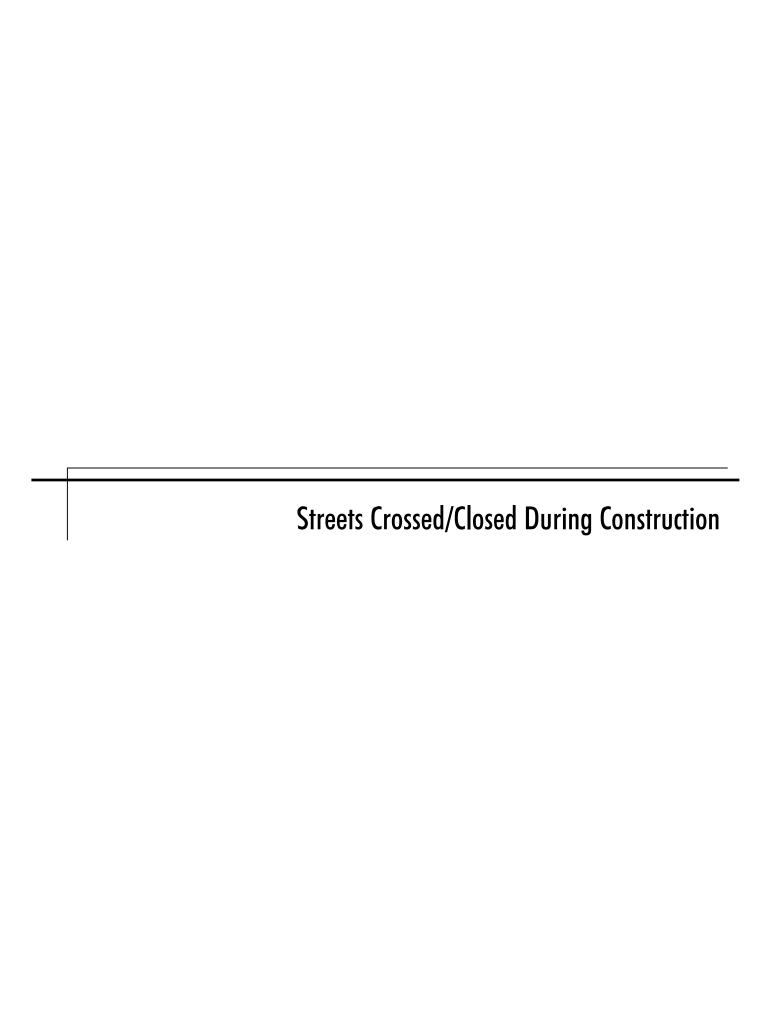
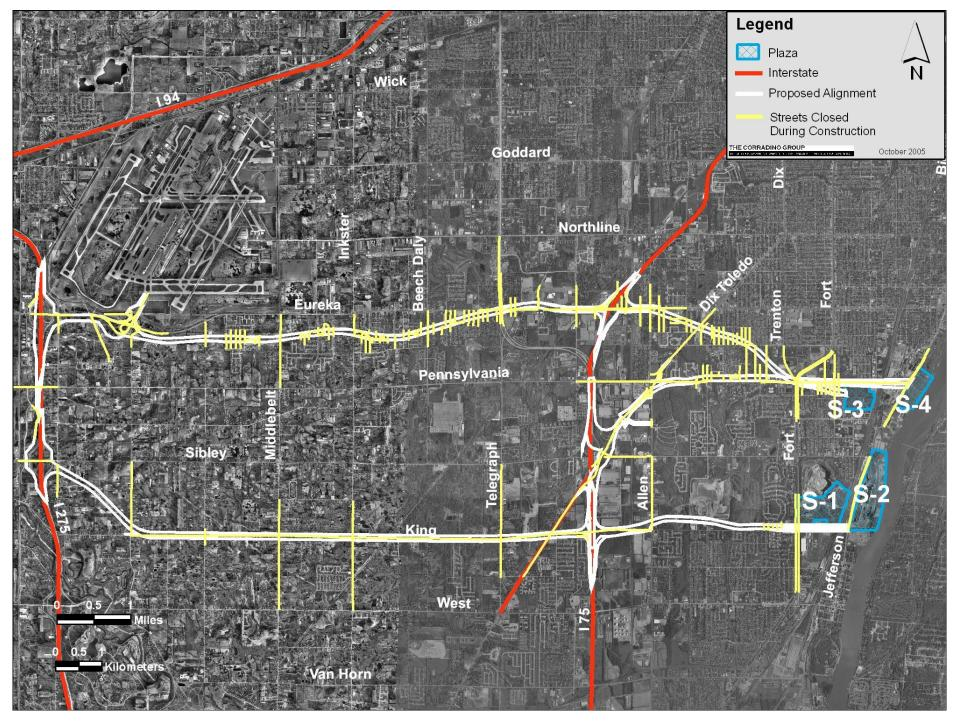
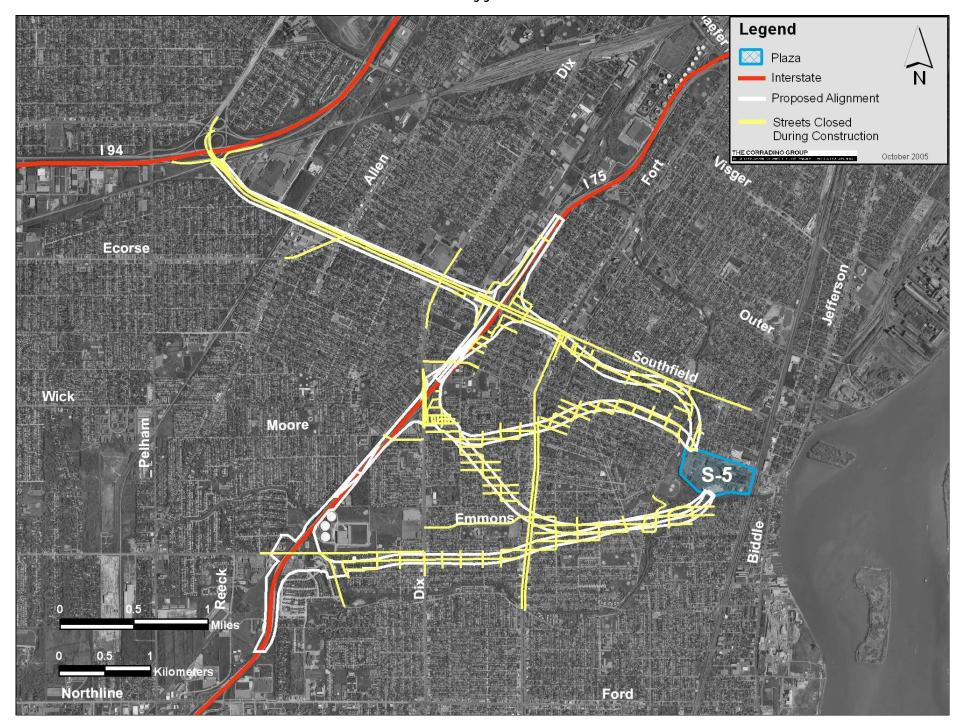
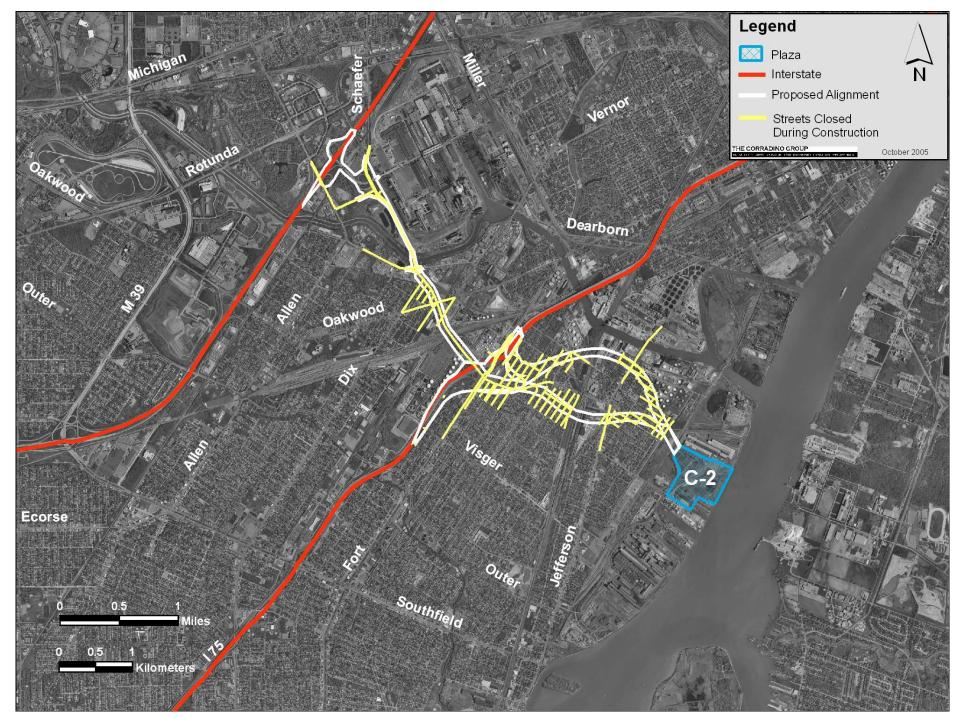
3.1.7 Assess How the Project Can Be Built (Constructability)



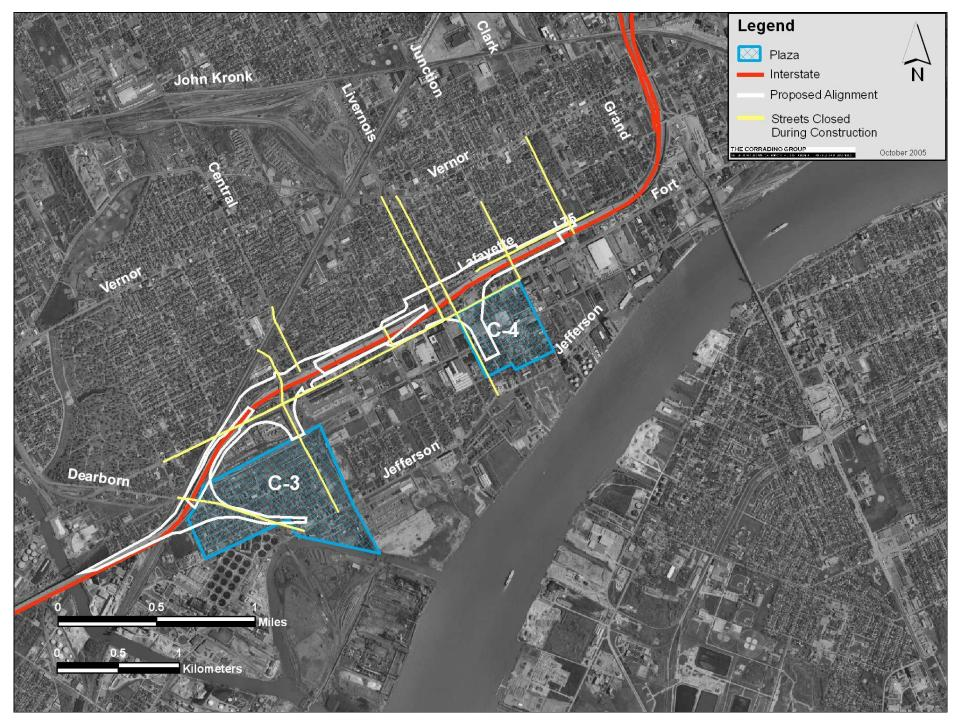
Streets Crossed/Closed During Construction S-1 through S-4

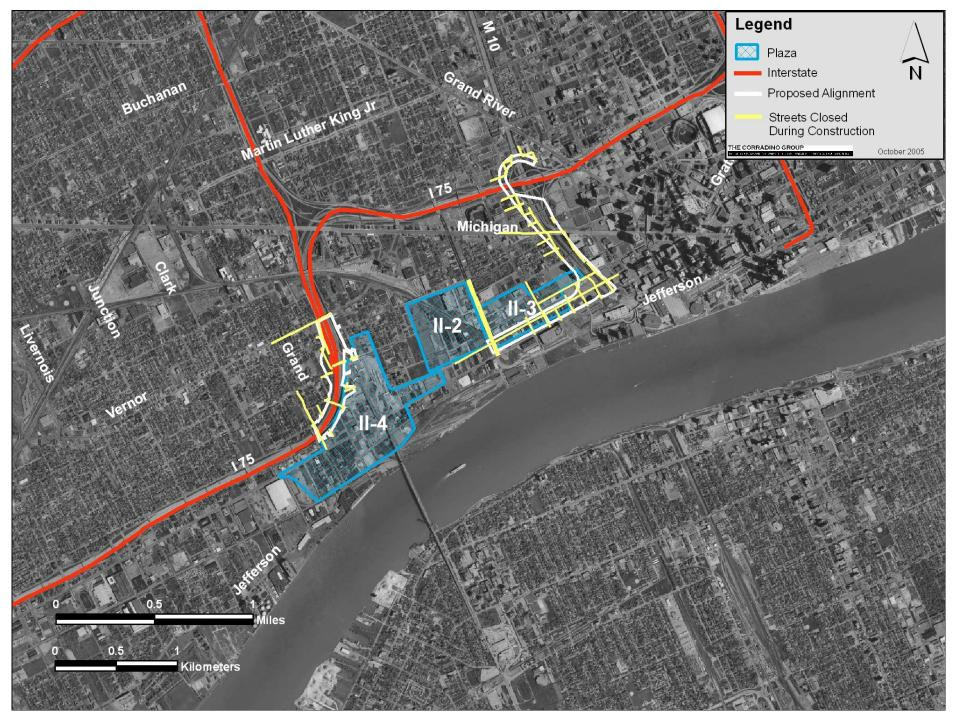


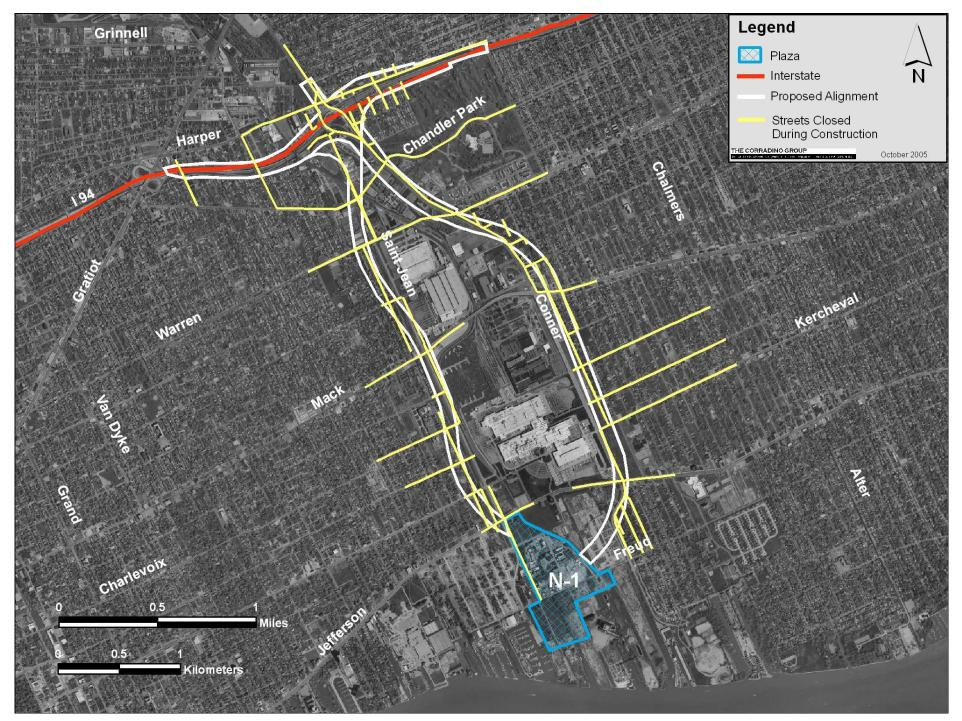


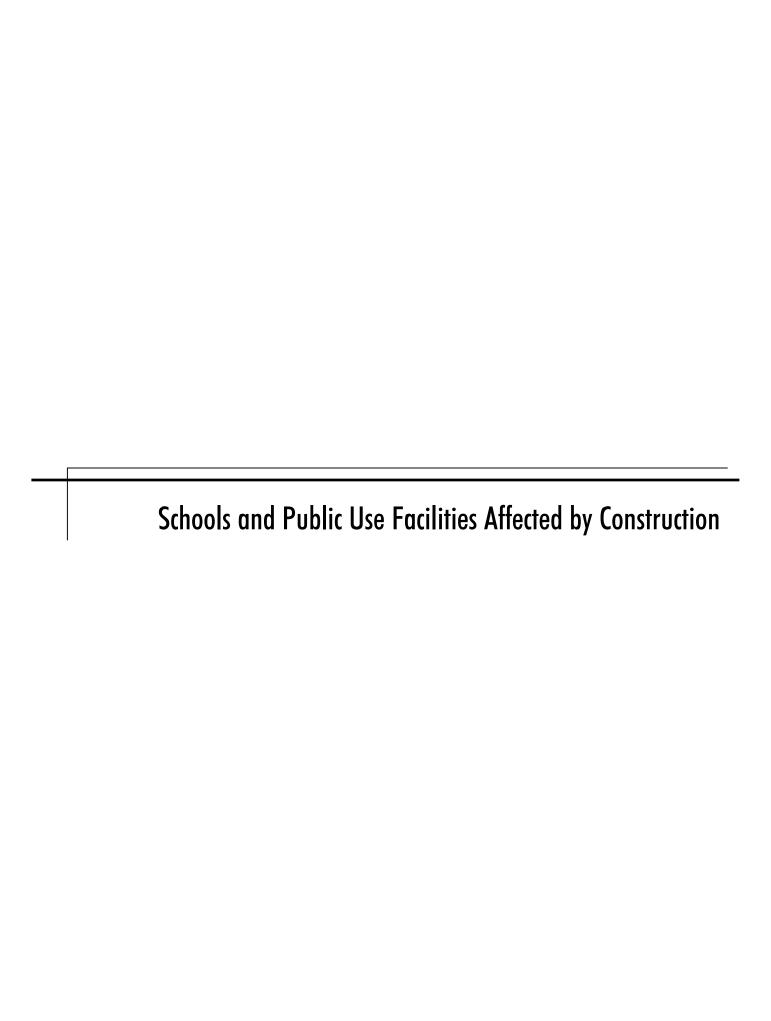


Streets Crossed/Closed During Construction C-3 and C-4

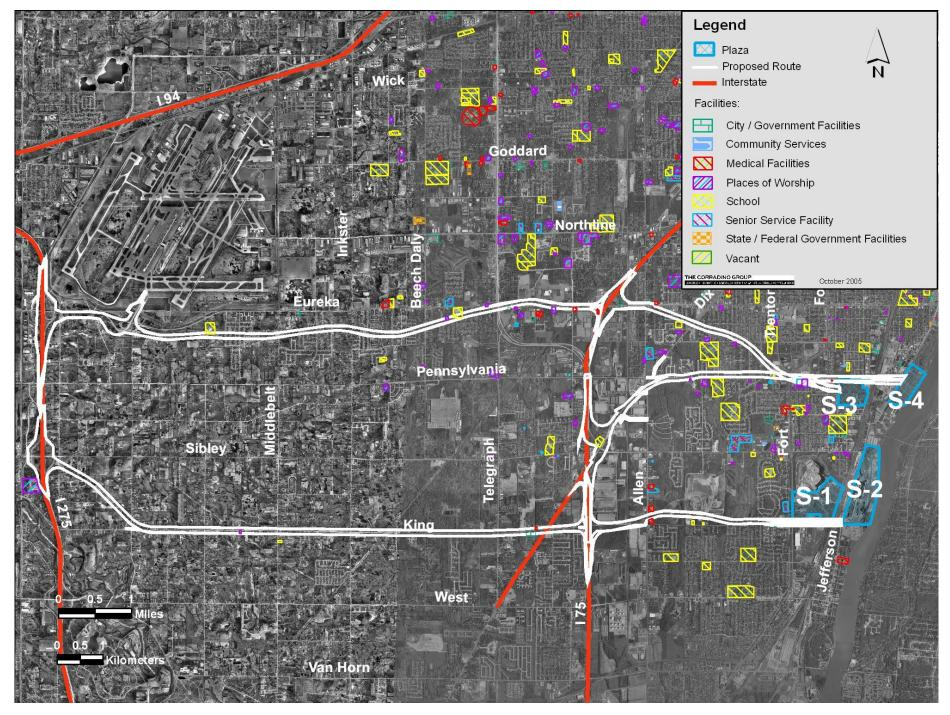


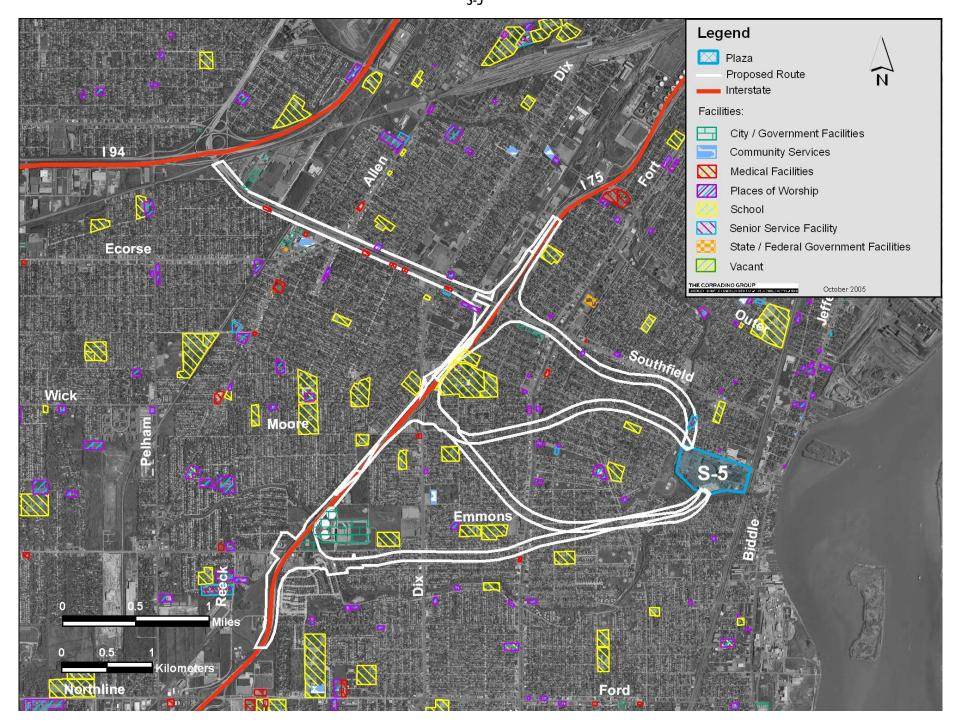






Schools and Public Use Facilities Affected by Construction S-1 through S-4





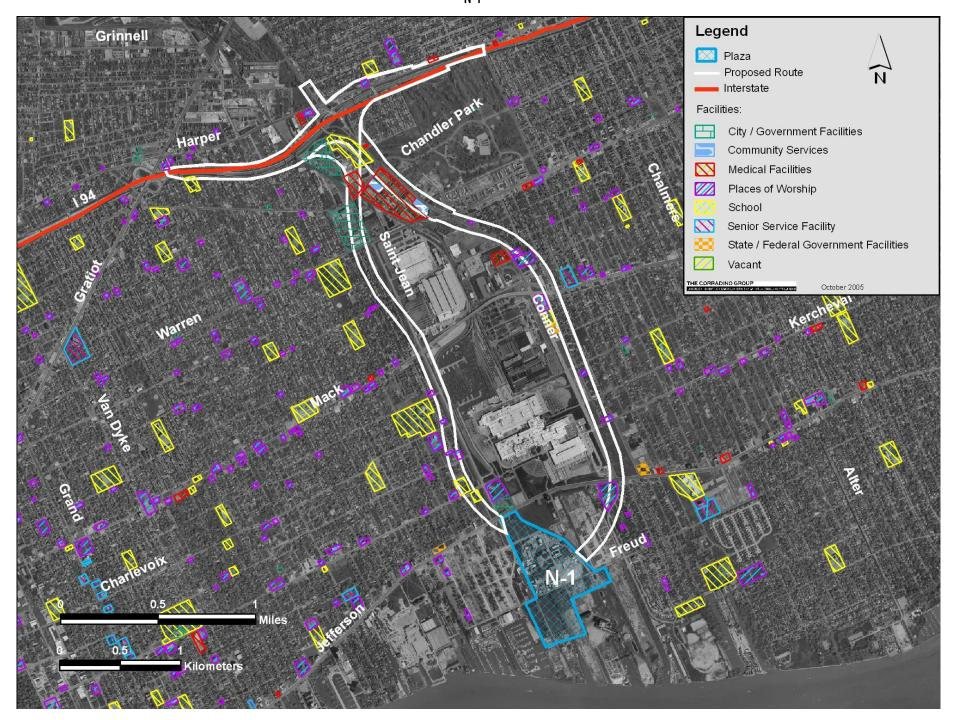


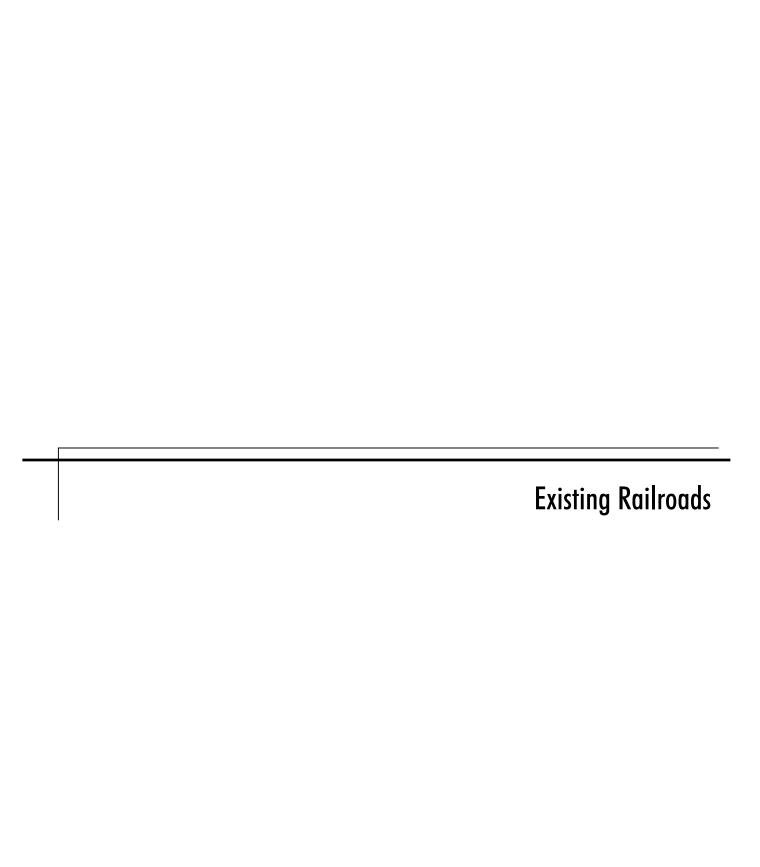
Schools and Public Use Facilities Affected by Construction C-3 and C-4

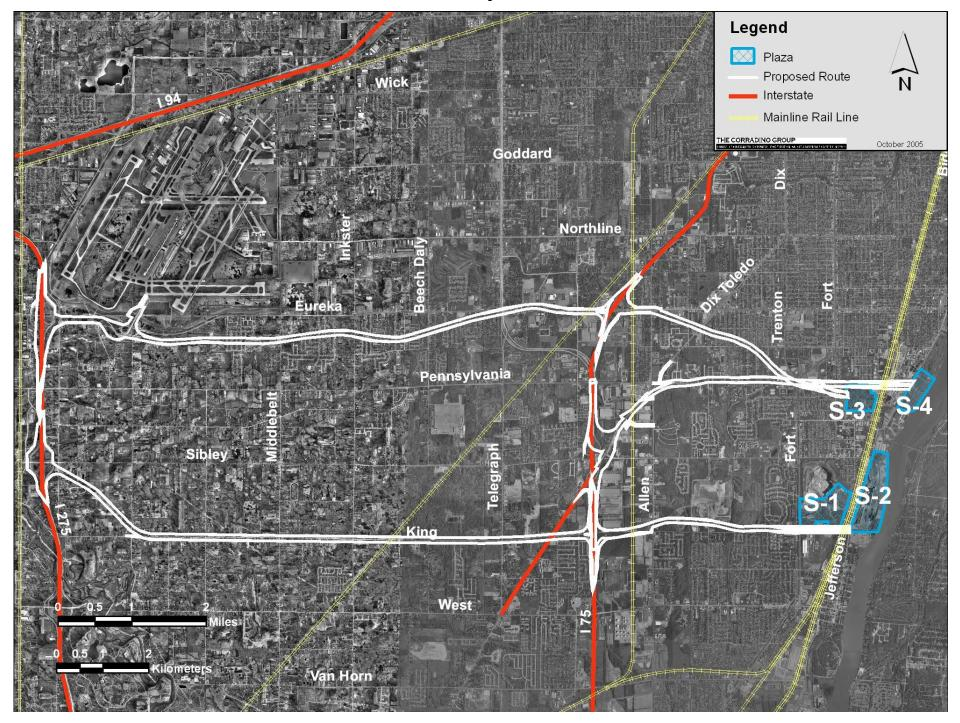


Schools and Public Use Facilities Affected by Construction II-2 through II-4

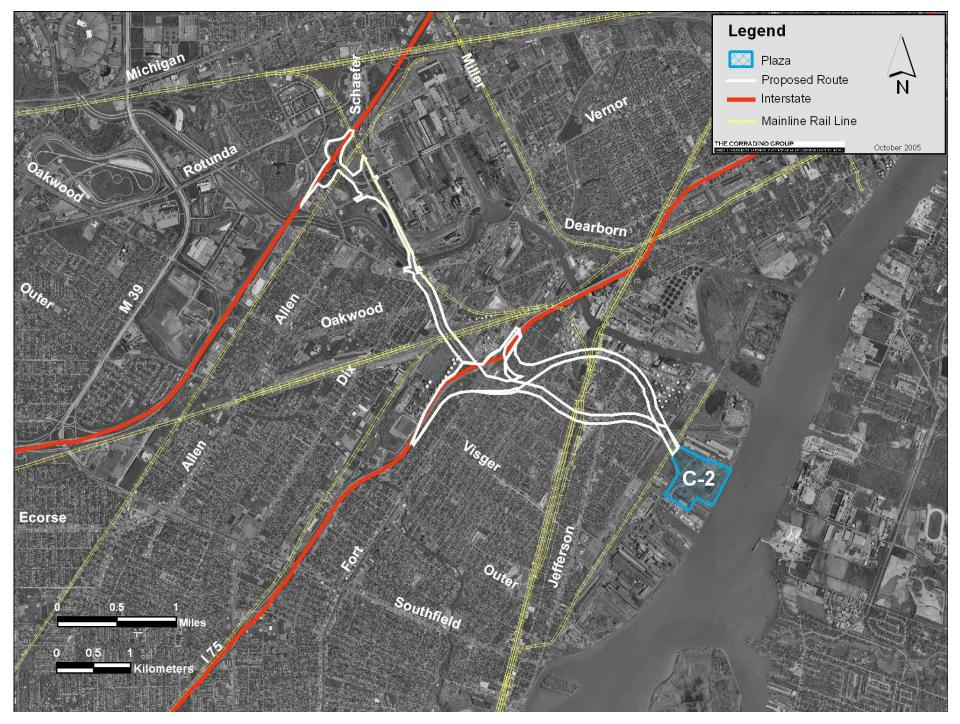




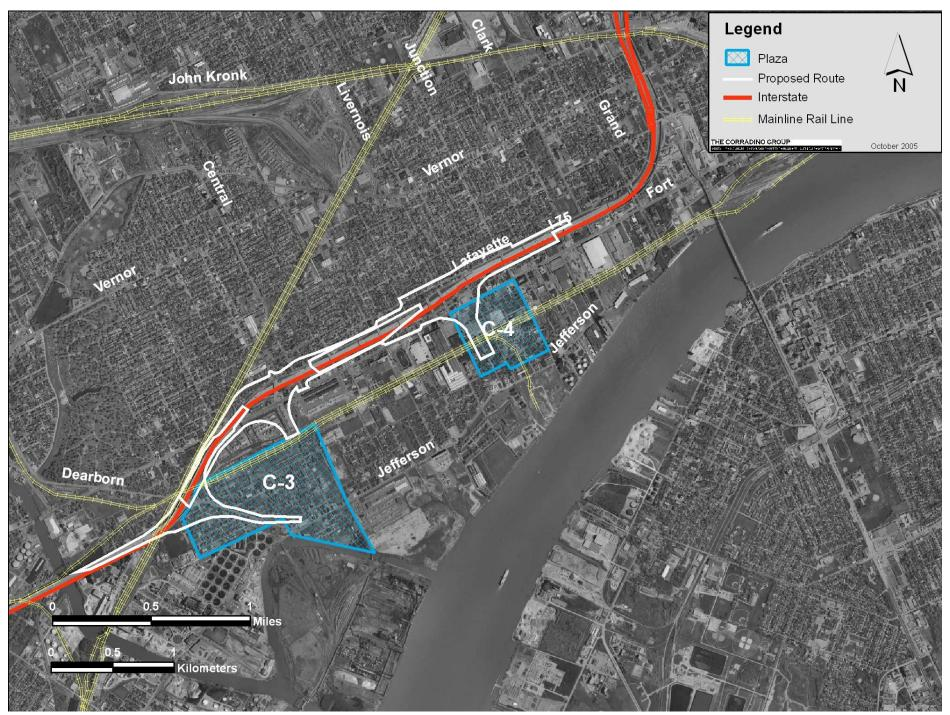




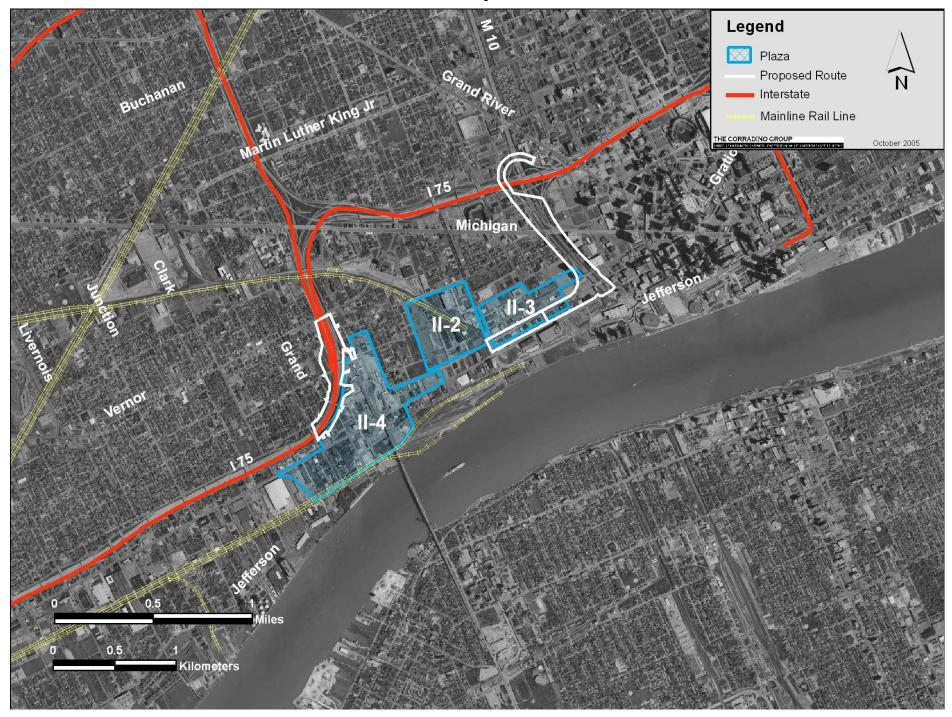


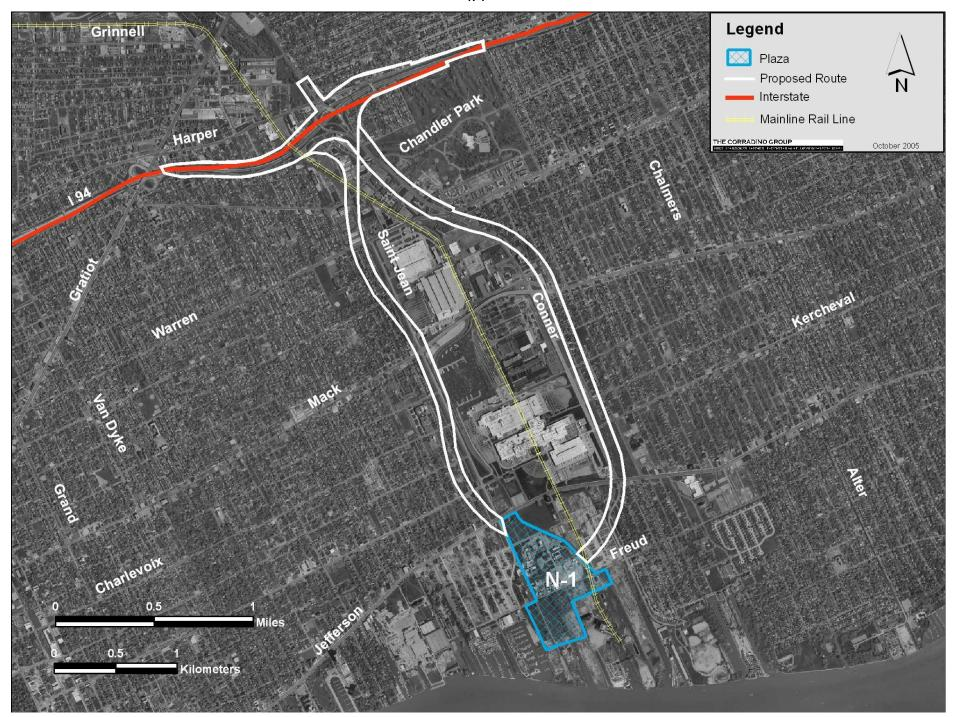


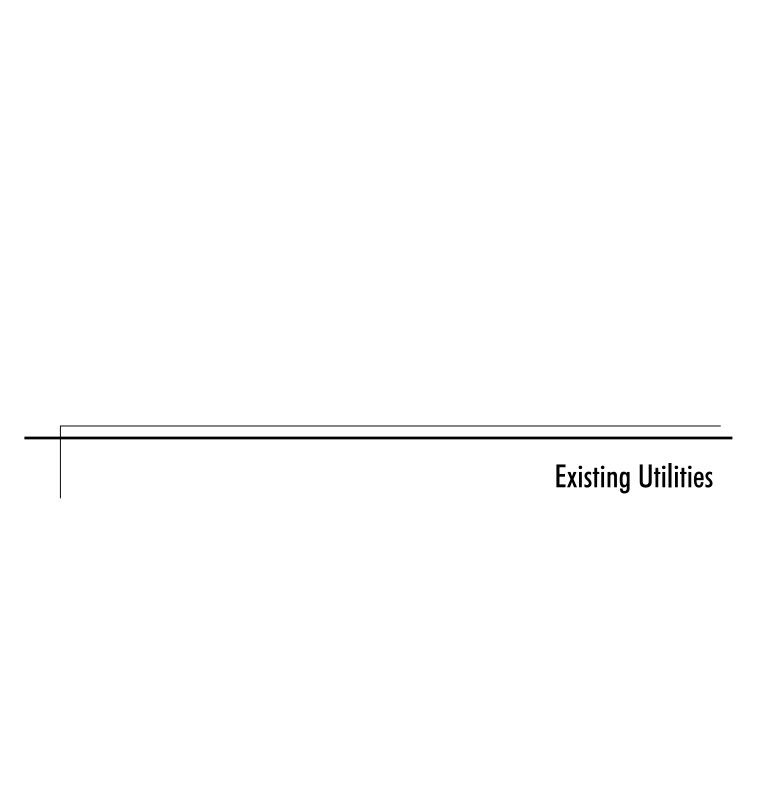
Existing Railroads Crossed C-3 and C-4



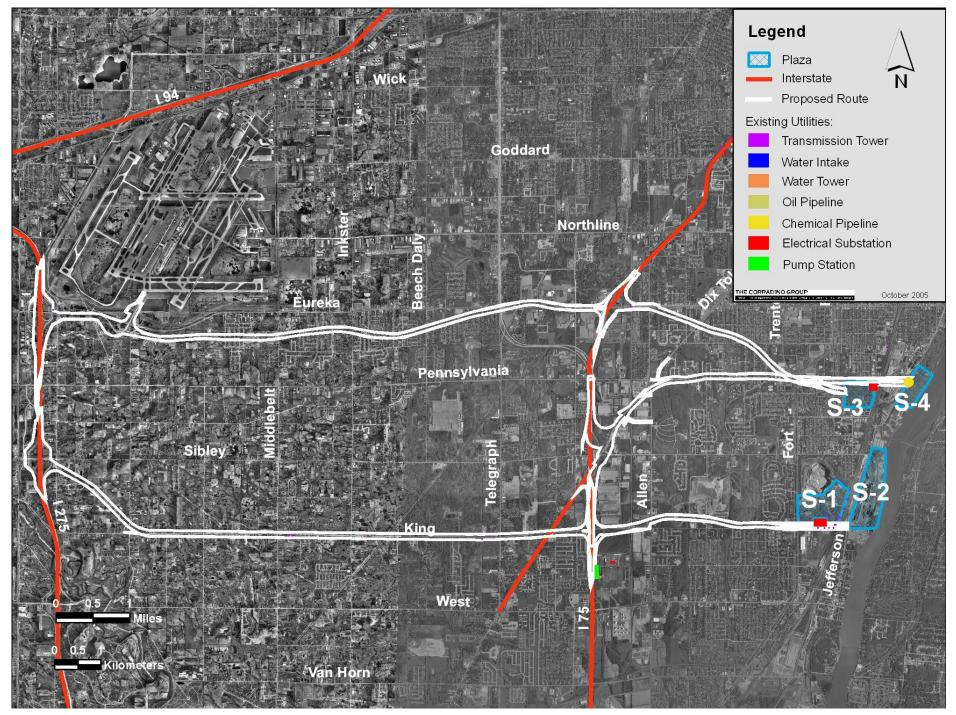
Existing Railroads Crossed II-2 through II-4

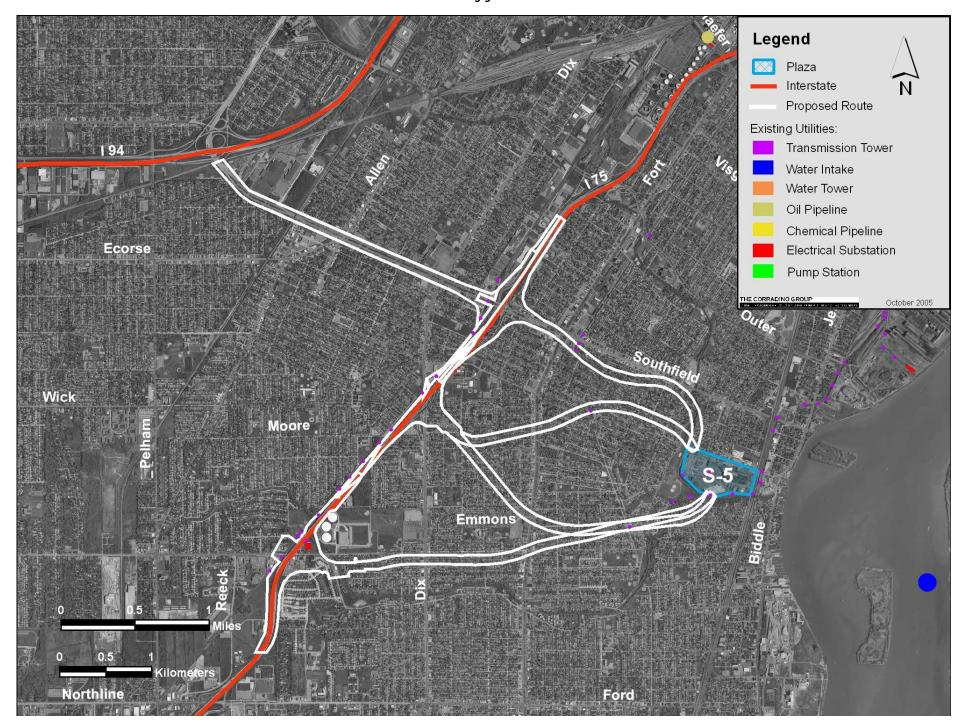


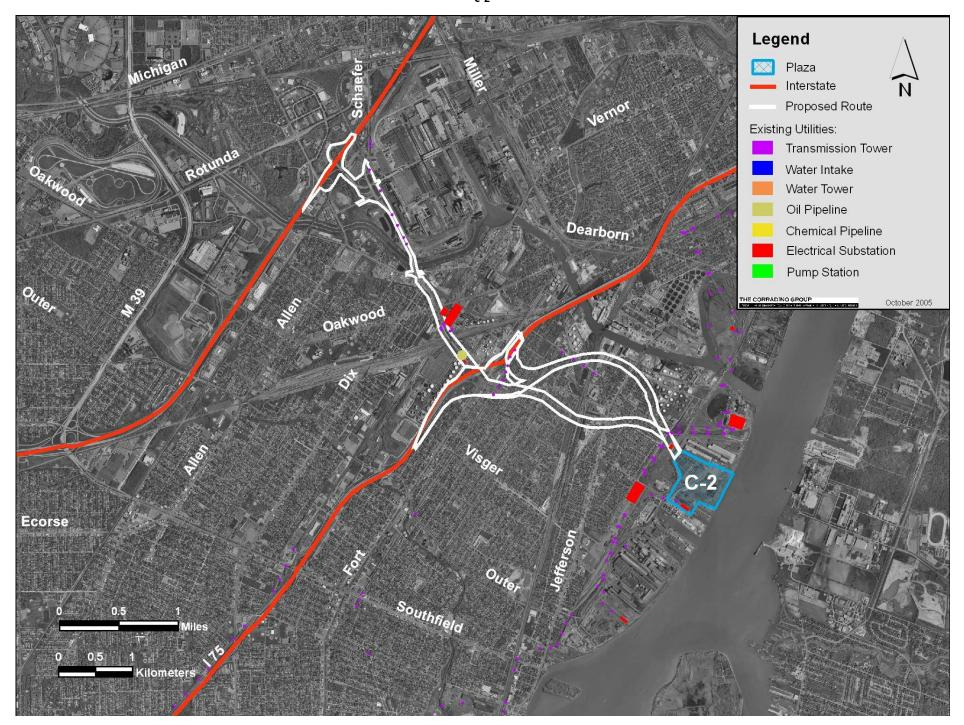




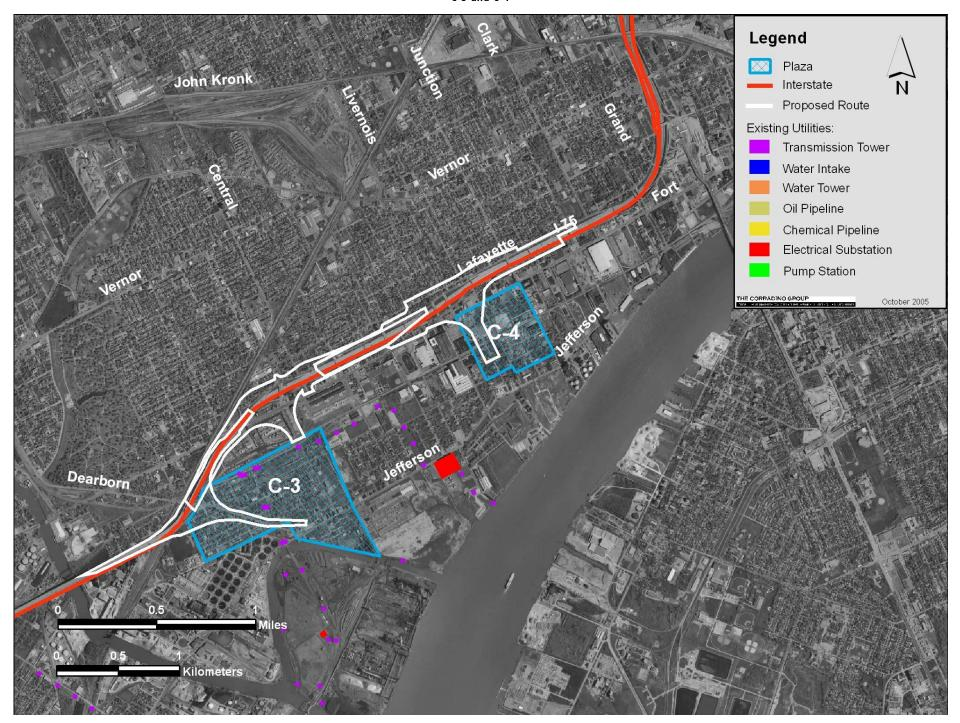
Utilities S-1 through S-4



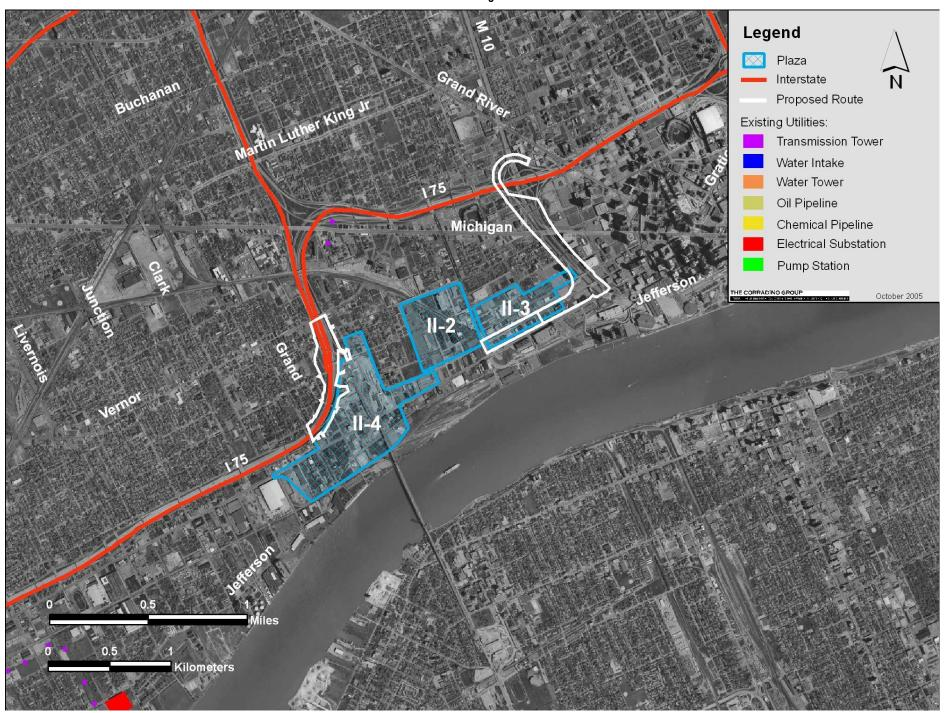


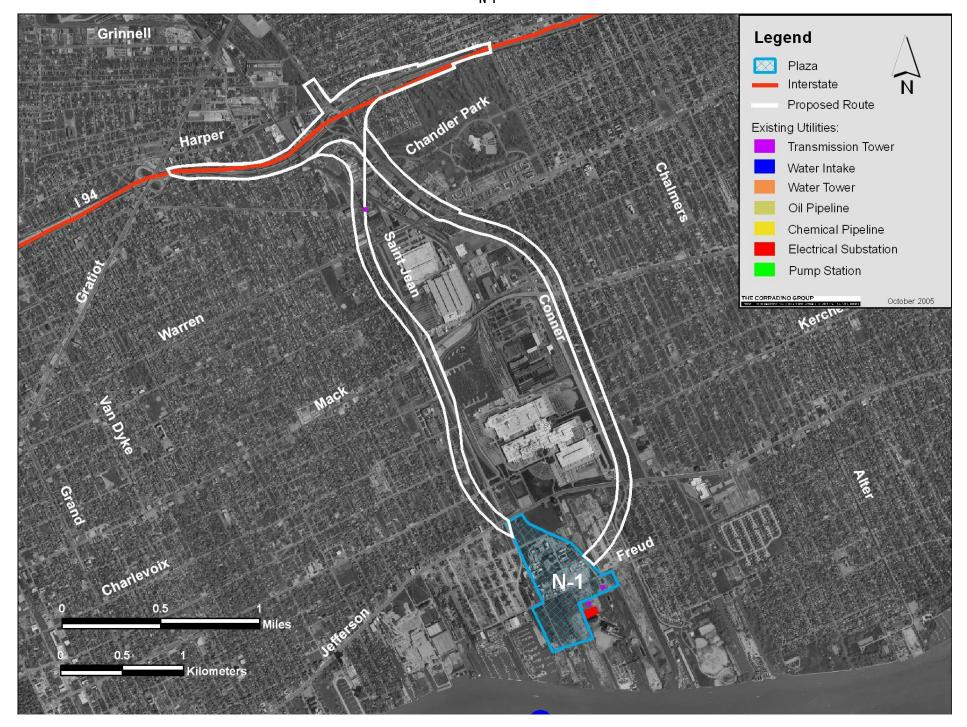



Utilities C-3 and C-4



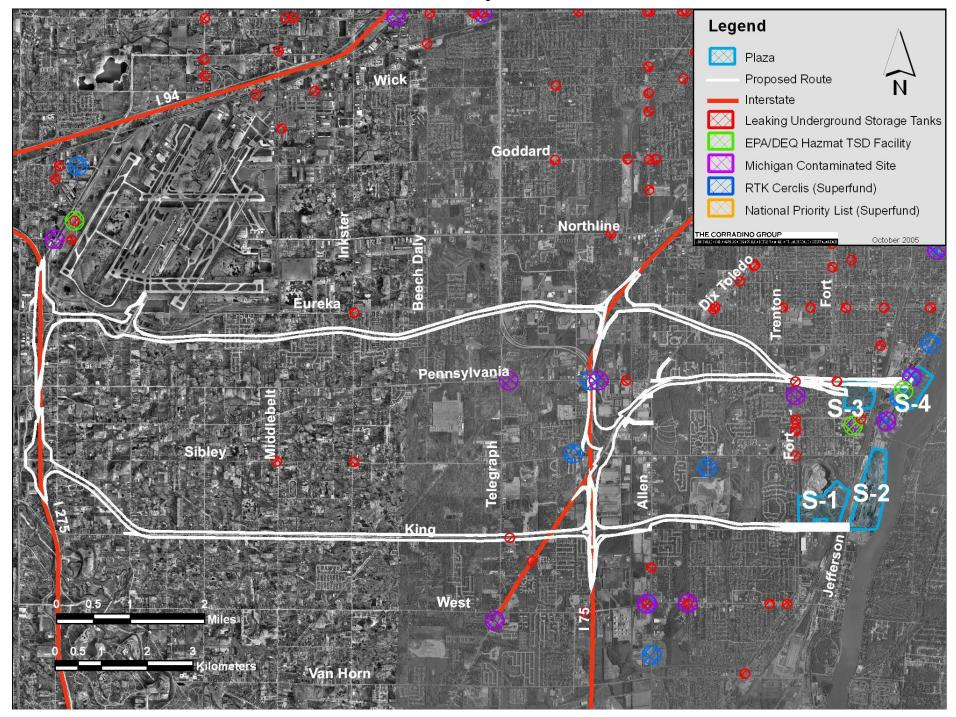
Utilities II-2 through II-4

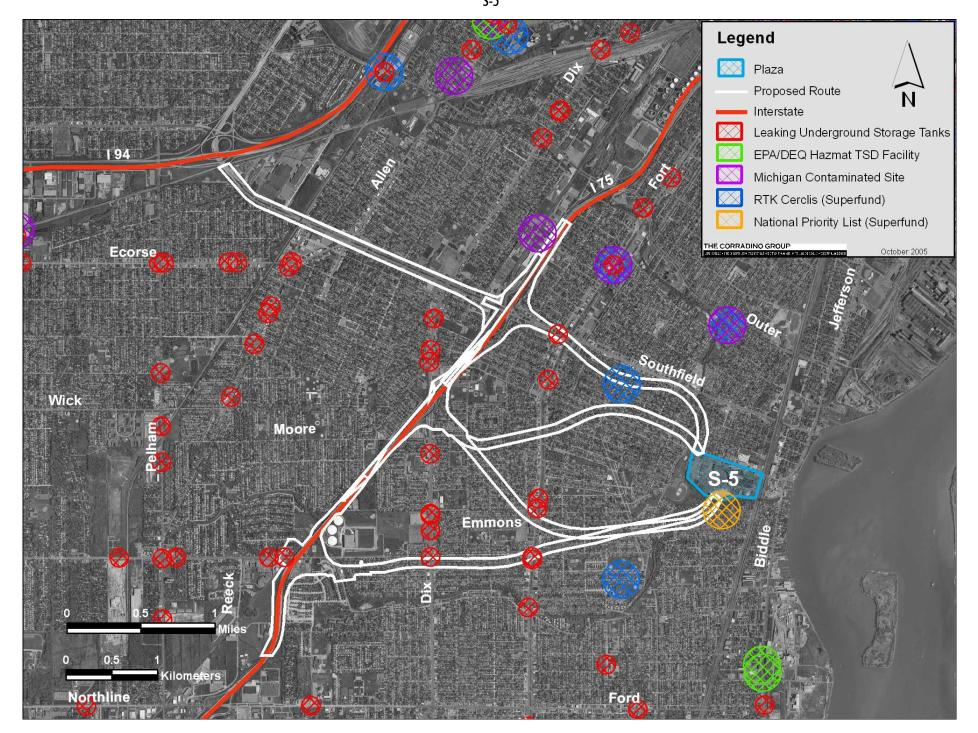


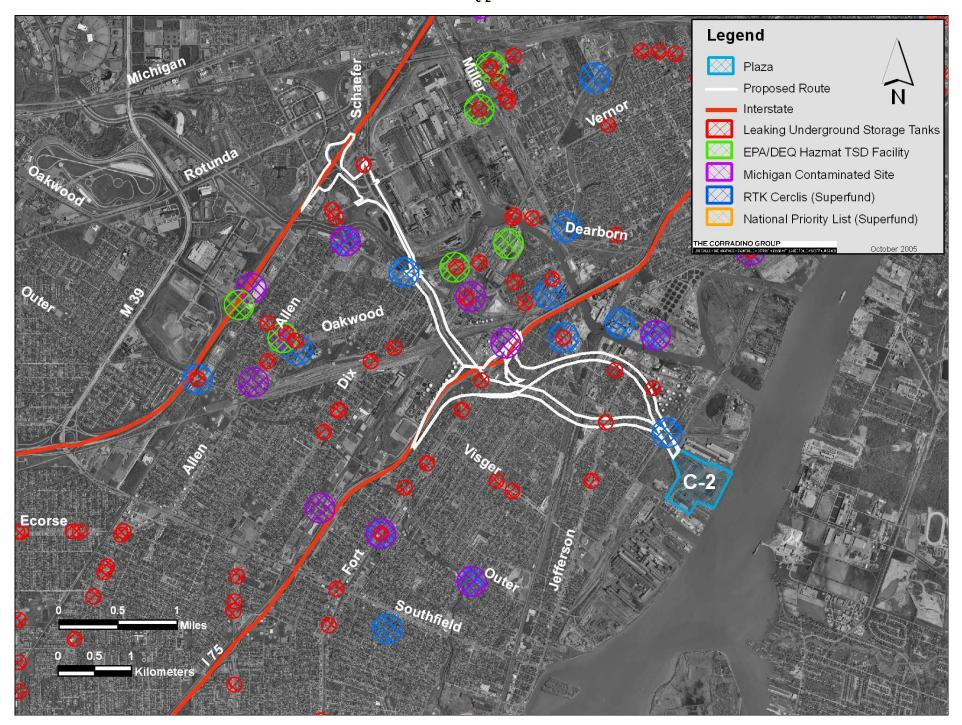




Contaminated Sites S-1 through S-4







Contaminated Sites C-3 and C-4



Contaminated Sites II-2 through II-4

